



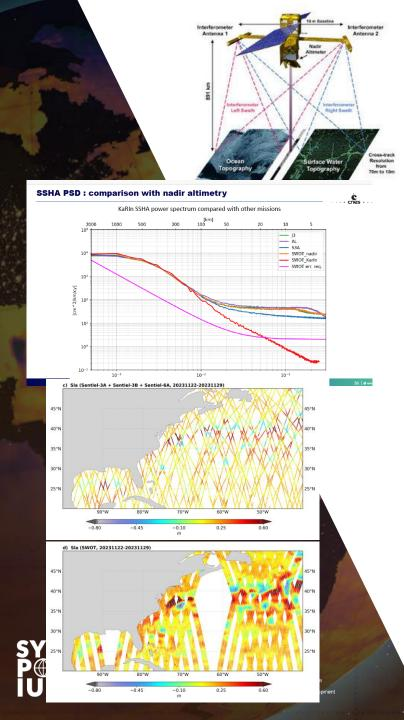


Impact of SWOT Data in a global high-resolution analysis and forecasting system

Mounir Benkiran, Ergane Fouchet, Pierre-Yves Le Traon and Elisabeth Rémy (Mercator-Ocean International)

mbenkiran@mercator-ocean.fr





# Outline

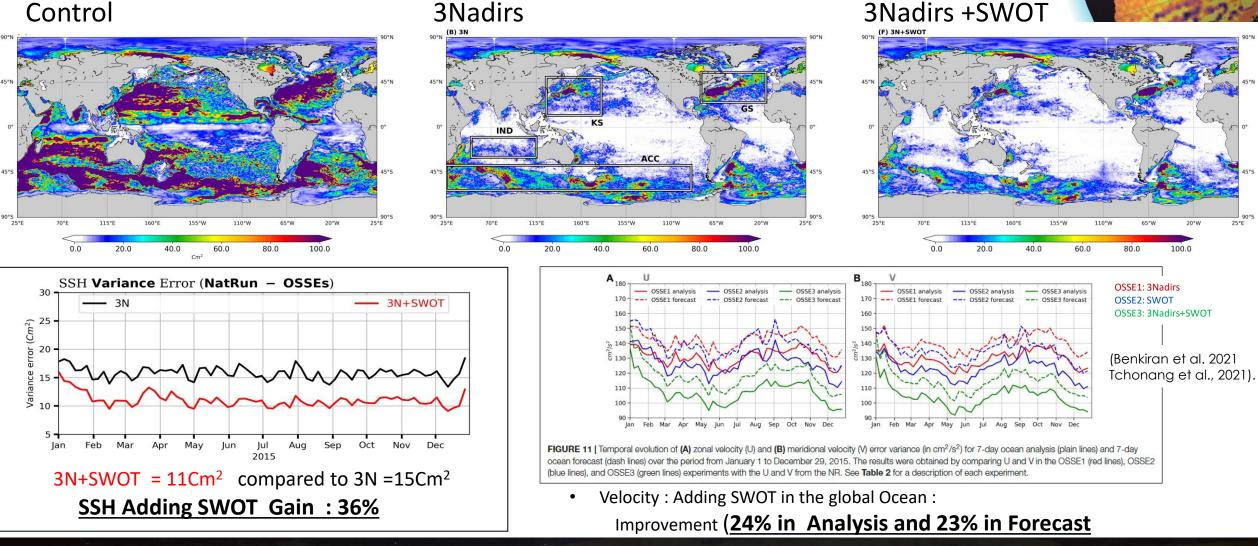


## ➤ Motivations :

- Addition of wide swath altimetry assimilation to other data
- Estimation of the impact of SWOT data assimilation in a global system:
- Ocean Observing System Simulation Experiments (OSSEs) have been performed to assess the impact of SWOT on the Mercator Ocean and Copernicus Marine Environment Monitoring Service (CMEMS) global, highresolution analysis and forecasting system.
- Ocean Observing System Experiments (OSEs) have been performed to assess the impact of SWOT on the Mercator Ocean and Copernicus Marine Environment Monitoring Service (CMEMS) global, high-resolution analysis and forecasting system:
  - Impact of SWOT 1Day Calval Phase
  - Impact of SWOT 21Day **Science** Phase

# OSSE : Impact of SWOT data assimilation in the global system

SSH Variance Error : <u>3Nadirs</u> vs <u>SWOT</u> (1-year OSSEs)







2021 United Nations Decade 2030 of Ocean Science 2030 for Sustainable Development

# OSE SWOT: 1-day CalVal Phase and 21-day Science Phase

- SWOT Level-3 (L3, AVISO<sup>+</sup>) product (version 1.0.2, <u>2km resolution</u>):
- I-day CalVal phase : 28<sup>th</sup>March 2023 10<sup>th</sup>July 2023
- 21-day Science phase : 26<sup>th</sup> July 2023 29<sup>th</sup> April 2024

Copernicus Marine Service global 1/12° modelling and data assimilation system

- ✓ Model : Nucleus for European Modelling of the Ocean (NEMO)
- ✓ Assimilation system (SAM2 (Système d'Assimilation Mercator V2))
  - Assimilation :
    - SST (ODYSSEA,1/10°)
    - In-Situ Temperature and Salinity profiles Coriolis
    - SLA: Sentinel-3A, Sentinel-3B, Sentinel-6A
    - ICE: L4 sea ice concentration (OSI SAF)
  - MSSH : HYBRID\_MSSH\_V5\_ORCA12\_r1 (cmems)
  - Validation : SLA(Jason-3, Saral/Altika, Cryosat-2, Haiyang-2B, Duacs L4), SST(OSTIA)





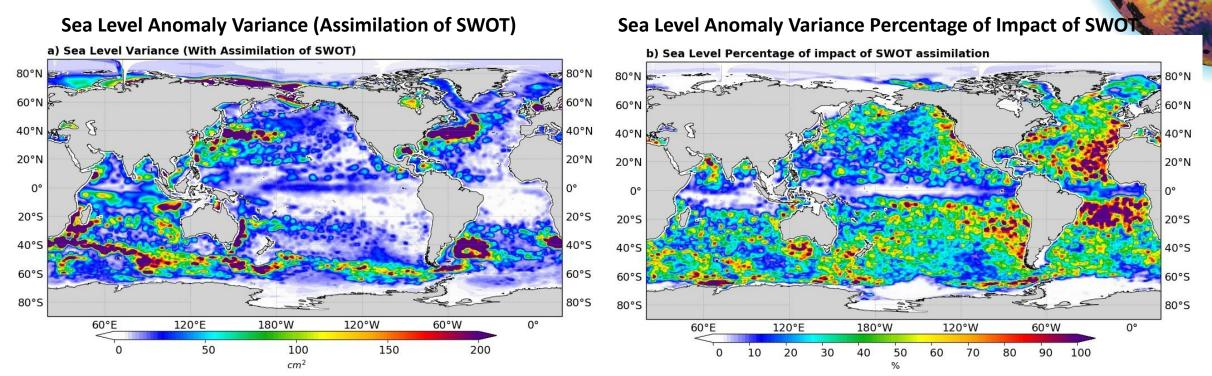






# Impact of SWOT Assimilation on Model Sea Level Anomaly

Simulation (OSE): Sep 2023-March 2024



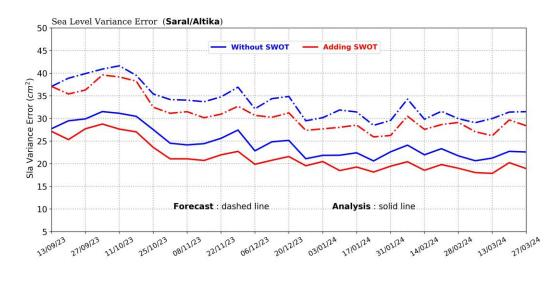
 Variance Percentage is higher in regions of low signal variability: SWOT provides more information than nadir altimeters.
Low impact in the tropical band (large-scale circulation): Nadirs control these region well.

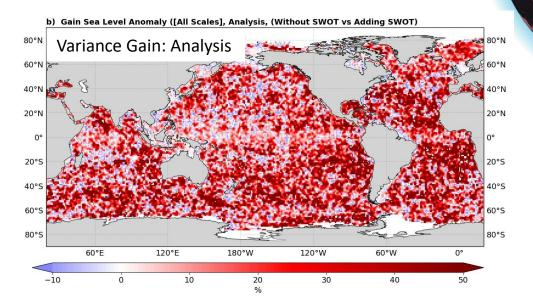




# Impact of SWOT Assimilation on model Analysis and forecast

VarError : Variance Error (Model Error relative to the No assimilated Saral/Altika)





#### Assimilation of SWOT:

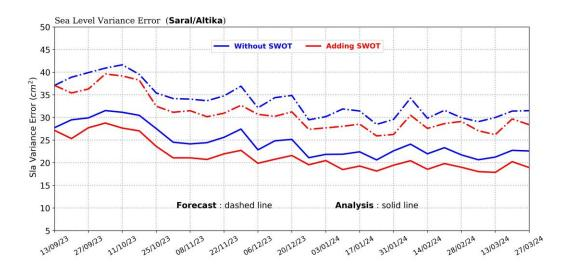
- ✓ Reduces the error compared no assimilated Saral/Altika (Forecast and Analysis)
- ✓ Gain is well distributed across the global ocean

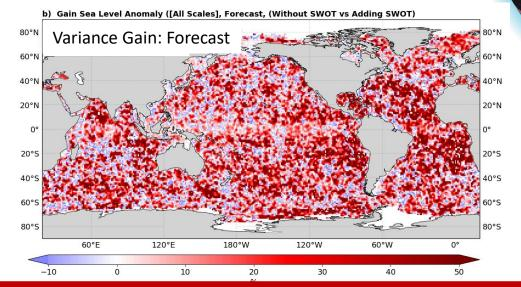




# Impact of SWOT Assimilation on model Analysis and forecast

VarError : Variance Error (Model Error relative to the No assimilated Saral/Altika)





Model error relative to the non assimilated Saral/Altika data (Improvement with SWOT)

Assimilation of SWOT: more mesoscale structures every where, positive impact in all regions

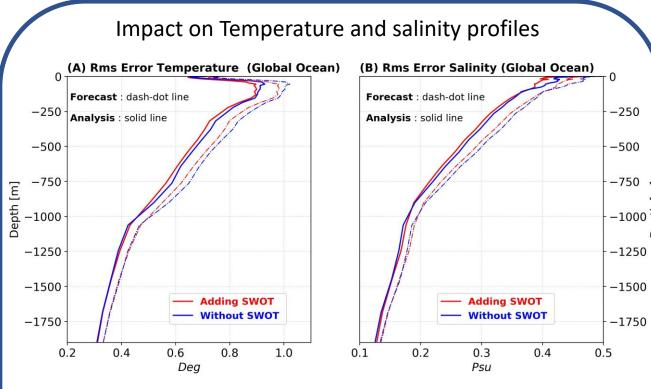
	Open Ocean		Coastal region	
	Analysis	Forecast	Analysis	Forecast
Low variability	15.1%	12.9%	13.4%	10.5%
High variability	14.5%	10.6%	14.0%	10.8%





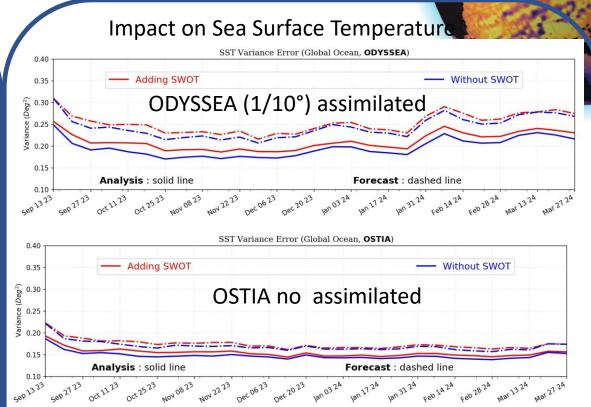


## Assimilation of SWOT: Impact on Temperature , Salinity profiles and Sea Surface Temperature



## Assimilation of SWOT:

- ✓ No degradation either in Forecast or Analysis
- ✓ Reduction of error between Surface and 1000m



## **Assimilation of SWOT:**

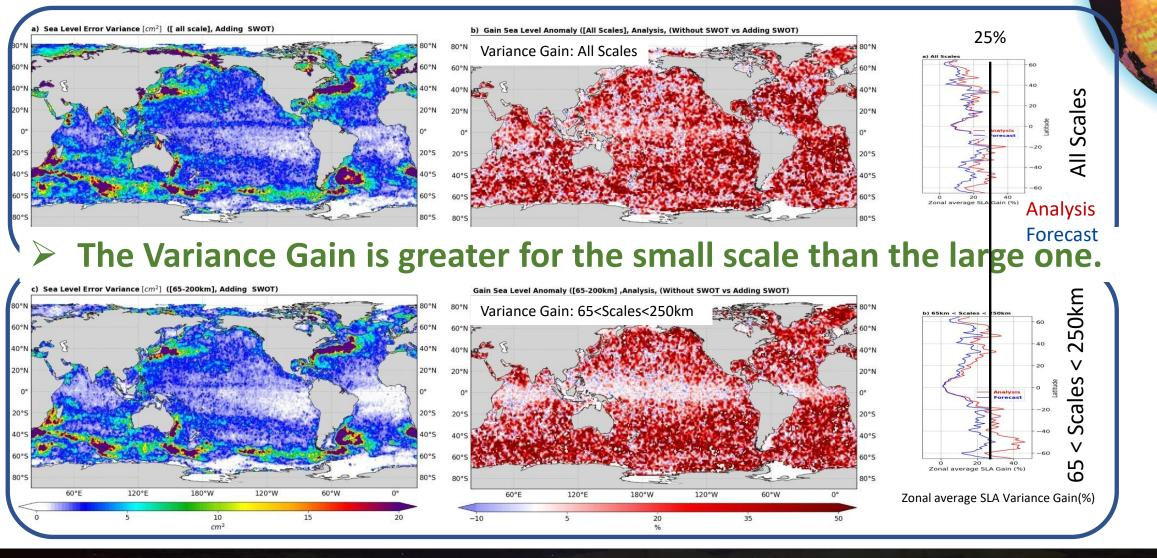
 Degradation (ODYSSEA) in Forecast (3%) and Analysis (5%):
Balancing the observation weight in assimilation (+ Observation Error) between SLA and SST?







## Impact of SWOT Assimilation on model Analysis (All Scales vs 65km < Scales < 250km)



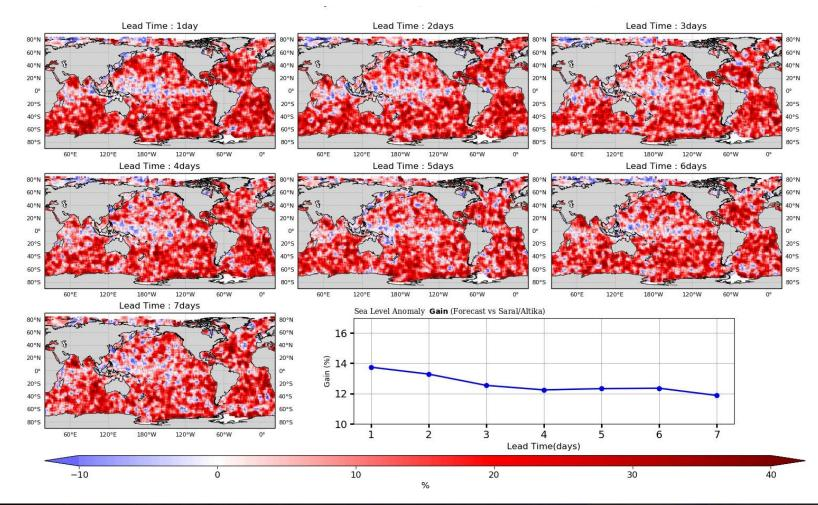







# Impact of SWOT Assimilation on model Forecast

Variance Gain Sea Level Anomaly (All scales, OSE SWOT, Model Forecast vs Saral/Altika) Lead times from 1-day to 7-days calculated on every 1°x1° area from Sep. 2023 to March 2024



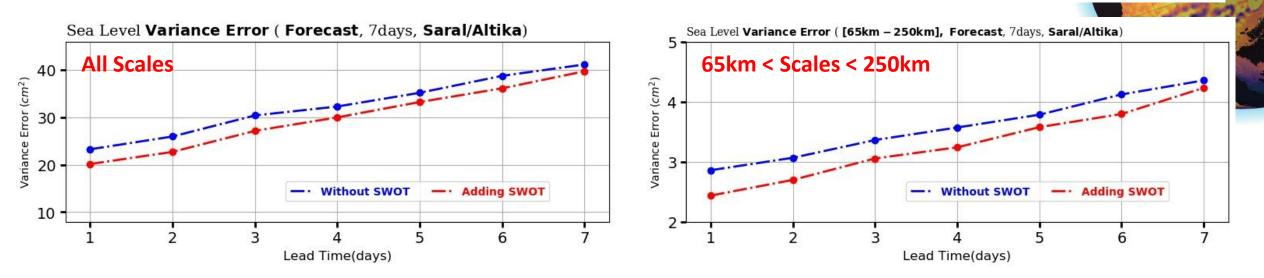


- Gain more important :
  - the mid-latitudes
  - the western currents area
  - The coastal regions.
- Decrease Gain with lead times:
  - 14% for 1-day Forecast
  - 12% for 7-days forrecast





## Impact of SWOT Assimilation on model Forecast (All Scales vs 65-250km)



Sea Level Variance error for each day of forecast (1-day to 7-days, cm<sup>2</sup>) considering the SLA on the Global Ocean, over the period from September 2023 to March 2024. Results obtained by comparing the SLA of the ocean forecast in the 3Nadirs (blue line), 3Nadirs + SWOT (red line) to the Saral/altika data.

#### **Assimilation of SWOT:**

- ✓ Gain of 1 day of forecast
- ✓ Reduction in Variance Error is more marked over the first three days on the mesoscale structures than the other scales.





## Impact of SWOT Assimilation on model <a>Forecast(6-day)</a>

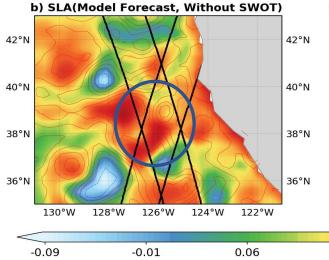
## California Current (14/11/2023)

Sea Level Anomaly and model dynamic (Relative Vorticity) :

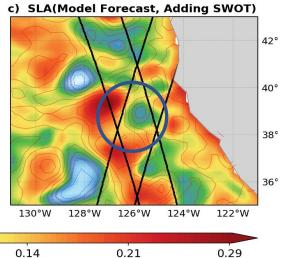
- $\checkmark$  b) SLA model forecast (without assimilation of SWOT),
- ✓ c) SLA model forecast (with assimilation of SWOT) The contours line present the Duacs product (AVISO),

т

The black lines show the limits of the two SWOT swaths of the day




#### **SLA : Model Forecast + Contour line : Duacs L4**

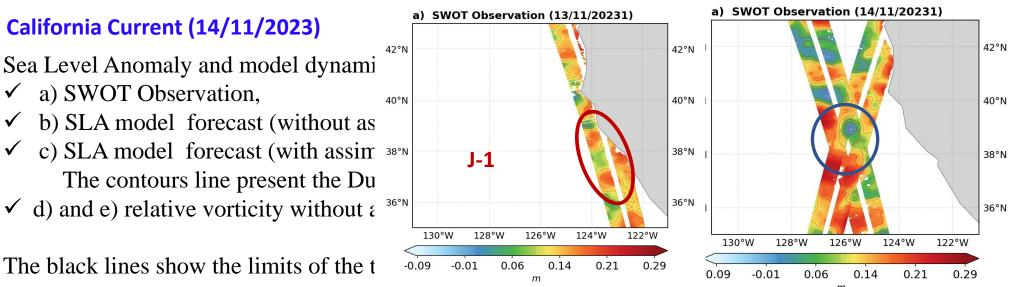









## Impact of SWOT Assimilation on model <a href="#">Forecast(6-day)</a>



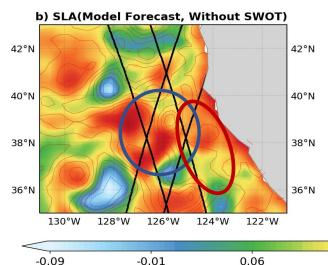
0.29

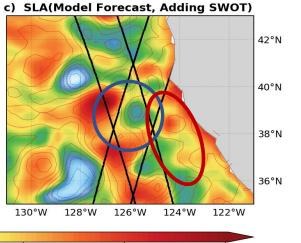


## SLA : Model Forecast + Contour line : Duacs L4

0.14

т



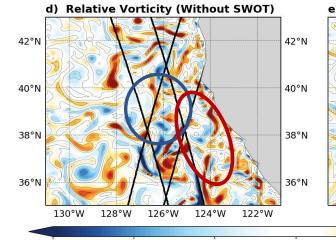


0.21

## **Relative Vorticity : Model Forecast (14/11/2023)**

0.00

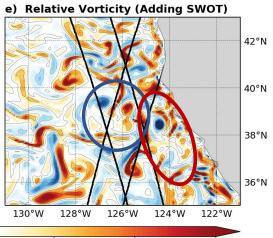
η /f



-0.10

-0.20

-0.30



0.20





0.10



0.30

# **Conclusions and perspectives**

## 1-Day CalVal Phase :

- SWOT data assimilation results show already a promising improvement of the quality of ocean forecasts (gain in variance >15%).
- The model is able to propagate this new information outside the SWOT Swaths.

## 21-Day Science Phase :

- The MOi/Copernicus Marine global ocean forecasting system is ready to assimilate SWOT (L3 products) data.
- Improvement in **analysis** (~16%) and **forecast** (~13.0%) for the global system
- A significant gain in SLA variance error for the small scale (65 250 km)

## Perspectives and Validation :

- Balancing the observation weight in assimilation between SLA and SST?
- Spectral analysis, effective resolution
- Impact on model dynamics (horizontal and vertical Velocity)
- Assimilation of SWOT Data with scale separation











2021 United Nations Decade 2030 of Ocean Science for Sustainable Develop

**ADVANCING OCEAN PREDICTION SCIENCE FOR SOCIETAL BENEFITS** 

Thank you!







EU

@ceanobs

INTERNATIONAL OCEAN GOVERNANCE















# Impact of SWOT Assimilation on model Forecast

#### Gain Sea Level Anomaly (65km<Scales<250km), OSE SWOT, Model Forecast vs Saral/Altika)

